McCoys Creek

- Drainage, Flood Control, Creek Restoration
- Economic Redevelopment
- Ash Remediation
- Recreational Trail
- Road and Bridge Improvements

FY 18-19	\$13,050,000
Total Project Cost included in CIP	\$62,450,000

McCOYS CREEK W.Beaver Memorial Playground

Church St

Houston St

JTA

Adams Lift Ev'ry Park

Forsyth St

Convention Center

Brooklyn

JS John:

BR

E Duval St lonroe St

church St

Porest

1-10 0

Erne

Dellw

Col

Central Riverside Elem, School

DIVEDCIDE

Upstream segmentrestored floodplain and creek

Legend **Existing Trail** Programmed Segment Additional Proposed Trail Proposed Trailhead

Edision Ave

Lenox Ave

Hollybrook

Park

Connecting McCoys to Brooklyn



Park Street | Forest to Stonewall

FY 18-19: \$2,200,000

Description: This project provides modifications to existing roadway infrastructure within the Brooklyn Neighborhood to enhance pedestrian and bicycle connectivity and improve vehicular safety. Improvements include adding a cycle track (2-way bicycle traffic), on street parking, expanded sidewalk areas, reduced roadway widths for safer pedestrian crossings and the addition of street trees.

Justification: The design intent for Park Street will provide a more multi-modal street within the urban core linking the Regional Transportation Center with the Five Points and Riverside neighborhoods. Enhanced pedestrian experiences will also promote economic development along the corridor.

Useful Life: 20 years

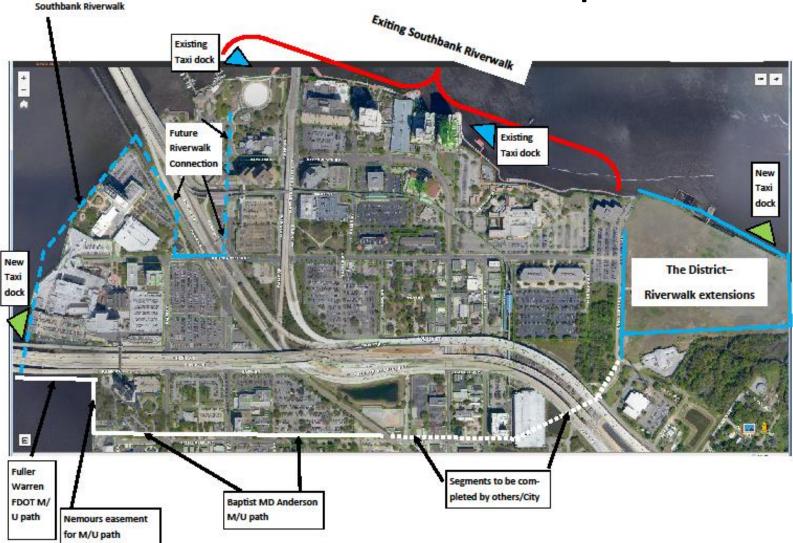
RATING CRITERIA: Public Health & Safety Strategic Priorities Fiscal Impact Economic Development Community Support & LT Planning Relationship to Other Projects Transit Needs



Park Sirver, he want hores if yes and adreed on get economics errors service.

Southbank Riverwalk and Overland Loop

Future route for



Southbank Riverwalk (One Call to Fuller Warren) 18-19 \$700,000 (Design) 19-20 and 20-12 \$6,300,000 (Construction) 18-19 and 19-20 \$500,000 (Floating Dock)

Southbank Riverwalk (The District) Funded pursuant to 2018-313 17,000,000 (Bulkhead, Riverwalk and parks)

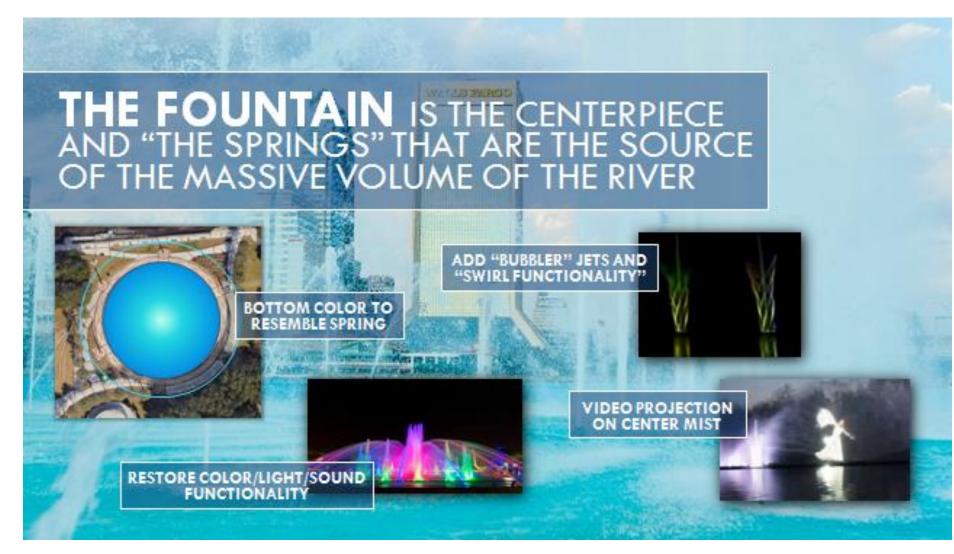
Southbank Riverwalk (Southeast Ventures) Developer to construct beginning in 2019

Southbank Overland Loop

Baptist/MD Anderson segments <u>under</u> <u>construction</u>

Childrens Way/Nira connections to Fuller Warren funded last year; <u>in design</u>

1230 Hendricks PUD <u>in permitting</u>- Developer to construct to Hendricks



"BY THE SHORE"- RIBAULT'S LANDING, FT. CAROLINE AND THE TIMUCUAN



EXTRAORDINARY THEMED PLAY PARK

Featuring French Galleon and story of Ribault Splash park and dry park







AT THE FORT- USING VANTAGE POINT TO OVERLOOK THE RIVER





OWL VIEWERS AND TELESCOPES TO SEE HISTORICAL VIEWS AND STARS FOR NAVIGATION

MURAL OF EXPLORERS, MAPS, FORT OR THE LIKE ON EXTERIOR UNFURLS ALONG WALLS

FROM PAST TO PRESENT- EXPLORE THE BEAUTY OF THE NATURAL FLORIDA



AMPHITHEATER for viewing Fountain Show

PICNIC AREA FOR GROUPS Wall surround becomes story board



LUSH GARDEN WITH BARTRAM BOTANICALS line walking path with benches under trees near riverfront



- Fountain Project **proceeding under Design Build** continuing contract (18-19: \$1,300,000 additional funding; 19-20: \$1,200,000 to complete all elements
- Bartram Garden and picnic area **in design** by Parks to be complete in November (funding from 17-18)
- Ribault Discovery Playland, splash pad, restrooms and concession; Pump house mural and venue- in preliminary design and scoping; 18-19: \$900,000 design and partial construction; 19-20: \$1,600,000 (construction balance)

Southbank Docks/Ramps

St. Johns River Marina- **Design for deepening ramp nearing completion**; 19-20: \$500,000 for construction

School Board Kayak Launch- design 90%, permits received

Riverplace Finger Pier – Permits in process, due now; ready to bid

The District- Marina permits approved, construction to proceed with development- public access and taxi landing included

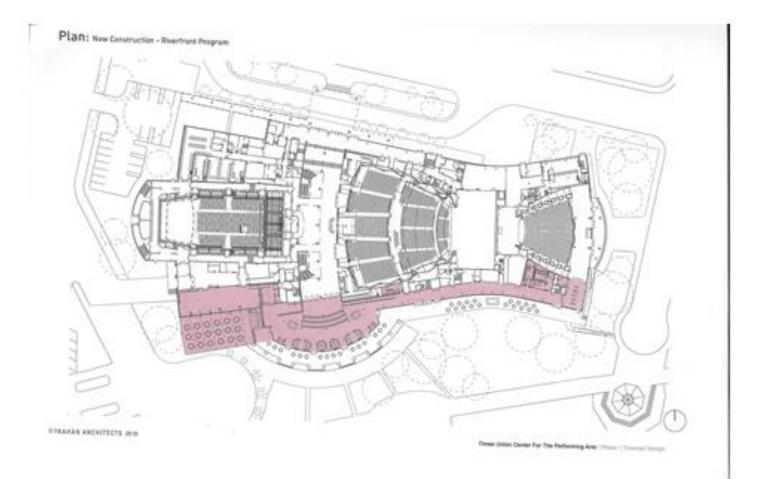
Northbank Riverwalk



Northbank Riverwalk

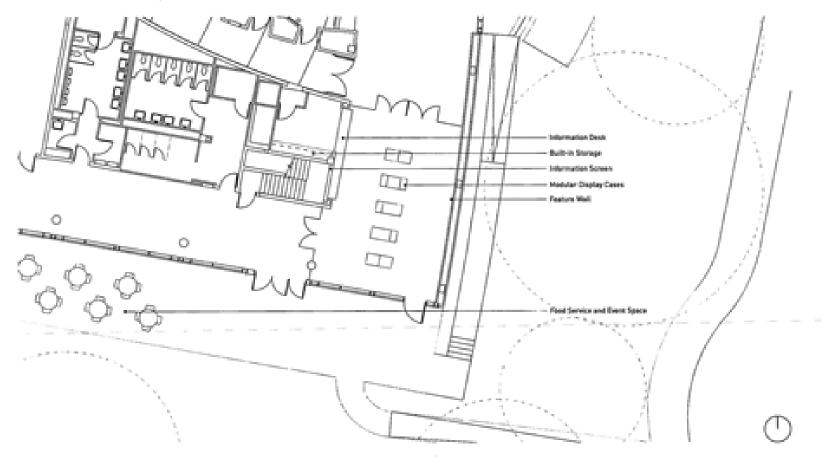
- Bulkhead replacement from Hogan to Pearl behind Performing Arts Center <u>in design</u>; fully funded for construction 18-19 (3,700,000)
- Riverwalk Wayfaring signage in design/construction to be installed by spring 2019
- Riverwalk Landscape enhancement new standards to be filed as legislation in December; installation using tree fund in Spring 2019

Northbank Riverwalk Downtown Visitor Center



Northbank Riverwalk Downtown Visitor Center

Plan: Visitors Center/Oilt Shop




OTRAMAN ABORITECTS 2010

Times Union Center For The Performing Arts | Phase 1 Concept Design-

Wallcast Outdoor Venue

for Livestream and Cinema modeled after Soundscape Park in Miami Beach






Livestream of New World Symphony, theatrical performances, and projected movies








Space on projection wall and lawn seating comparable in size to our opportunity

Performing Arts Garden



Similar space for seating, distances using CSX wall as projection surface





Lawn seating very informal, unstructured

Projection from rear of seating lawn





Speakers create ring around edges of seating lawn Future Phases of Attraction include <u>nightly synchronized</u> <u>Light/Sound</u> show using Friendship Fountain and the St. Johns River Park ; the Performing Arts Garden and building facades; and eventually the Main Street and Acosta Bridges

> Miller Electric, TLC and The Moment Factory

currently engaged to develop concept of show,

cost estimates and hardware/software specs as

well as operating cost estimates (to be complete

by year end)





Façade outline lighting that changes color to







Turrell Skyspace

Tree lighting show



